

#3266 ~ Three Lot Corner

401 & 403 Highway 35 South and 1402 9th Avenue Neptune Township, NJ 07753

Land

Block: 409

Lot: 13, 14, 15

Land Size: 0.6168 Acre

Tax Information

Land Assessment: \$433,200.
Improvement Assessment: \$0.
Total Assessment: \$433,200.

 Taxes:
 \$ 8,292.

 Tax Year:
 2022

 Tax Rate:
 1.963/\$100

 Equalization Ratio:
 94.87%

 Updated:
 05/22/2023

Zoning: B-1 ~ Town Commercial

Remarks: Three Lots of Vacant Land Totaling 0.6168 Acre. Can Build 5,000 Sq. Ft.

Medical, Professional or Retail Building. Property is from Corner of 9th Avenue and Highway 35 and Includes Two Attached Lots with Frontage on Highway 35. Located Two Blocks South of Highway 33 (Corlies Avenue). Near Busy Retail and Jersey Shore University Medical Center. Easy Access

to Highway 18, 33, 35 and 71.

Price: \$499,000. ~ Sale

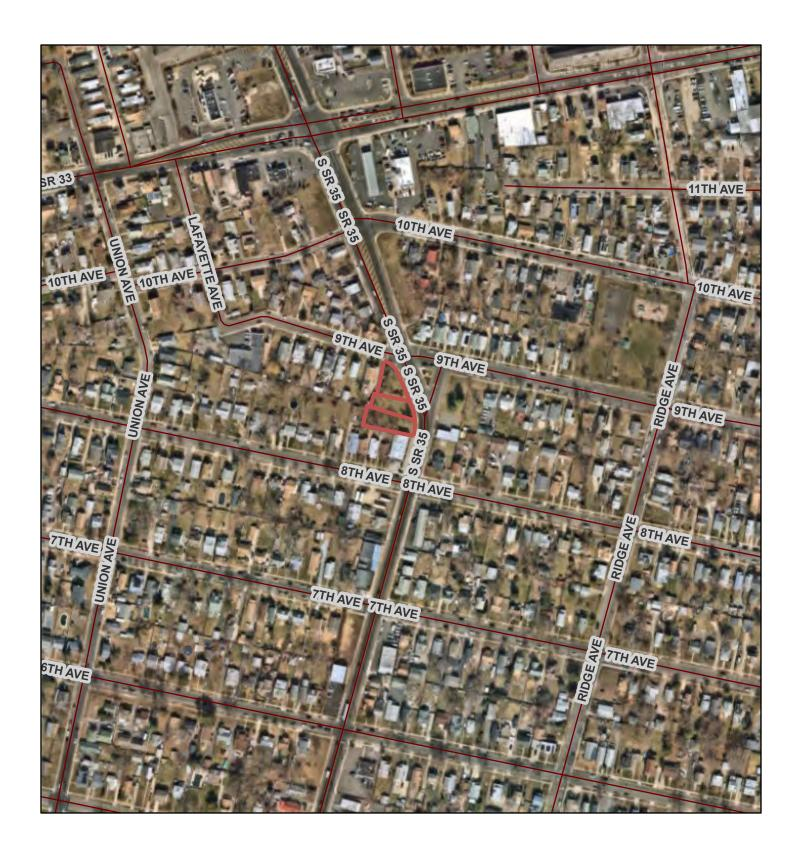
Please call **Ray S. Smith/Broker** of **Stafford Smith Realty** at (732) 747-1000 for further details.

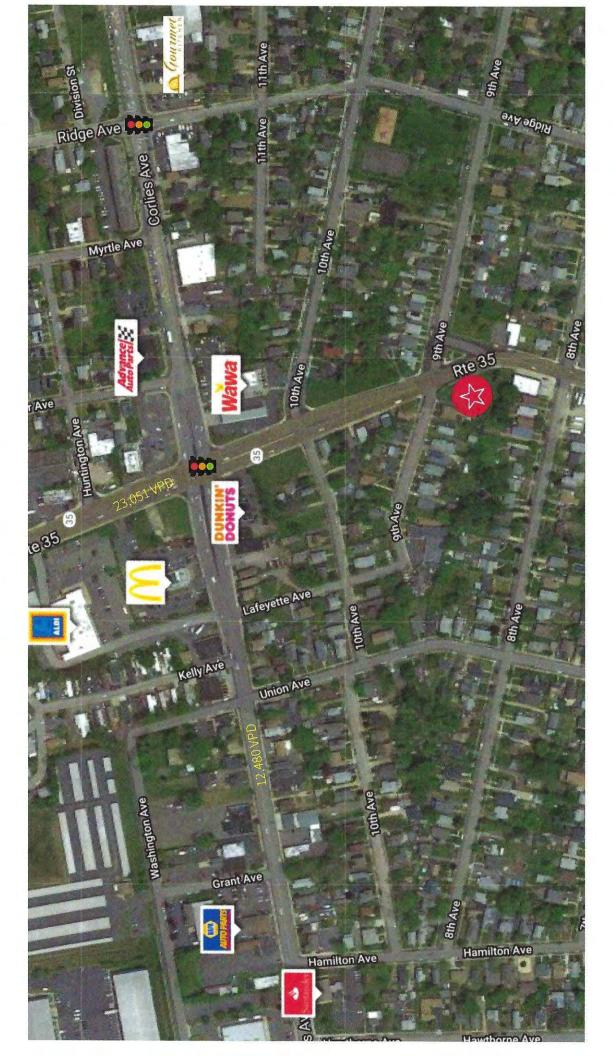
As we are representing the owner(s) of this offering, we ask that you do not enter the property without us and that you do not discuss the offering with tenants nor attempt to contact the owner(s). All information regarding property for sale, rental or financing is from sources deemed reliable. No representation is made as to the accuracy thereof and is submitted subject to errors, omissions, changes of price, rental, commission or other conditions, prior sale, lease, financing or withdrawal without notice.

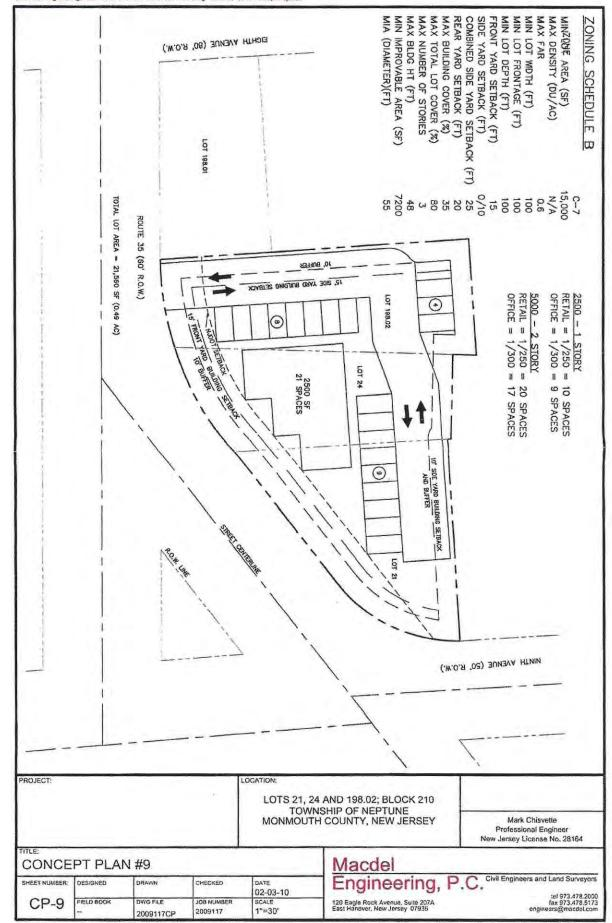


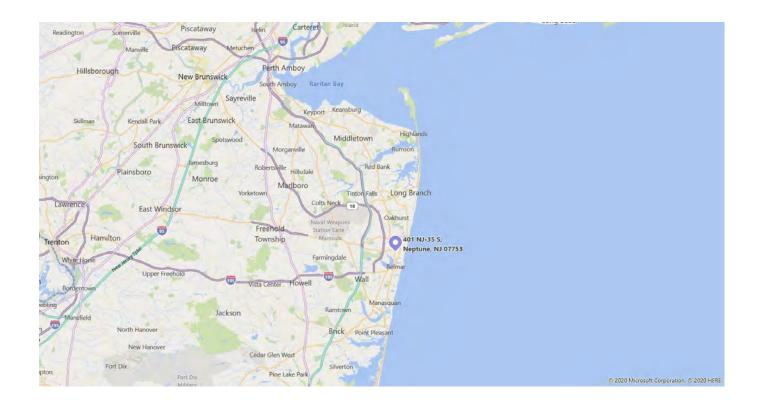
---- Road Centerlines

Parcels (cadastral non-survey)



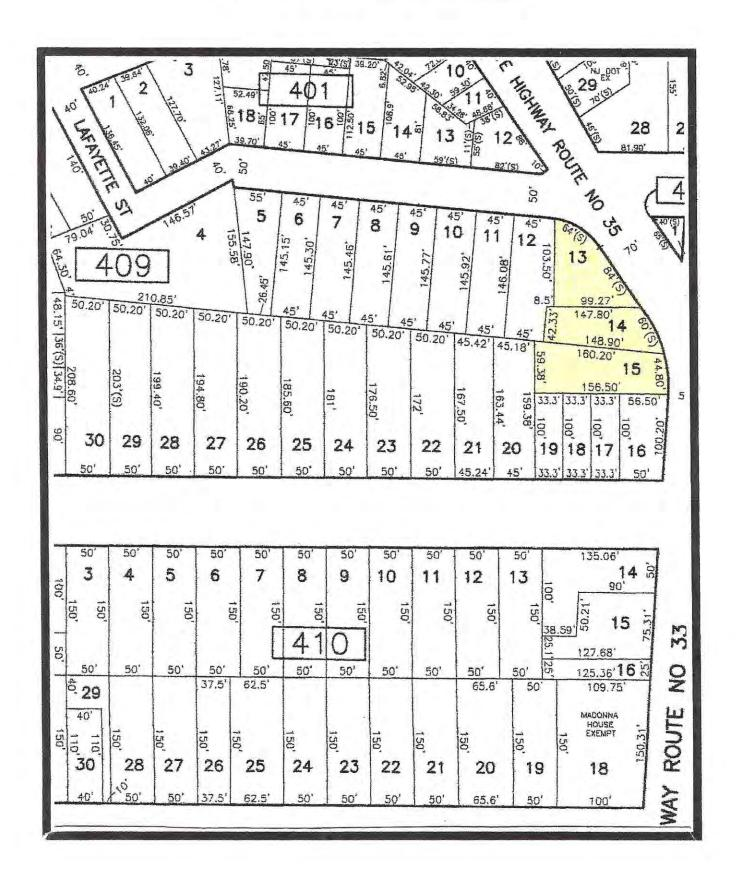




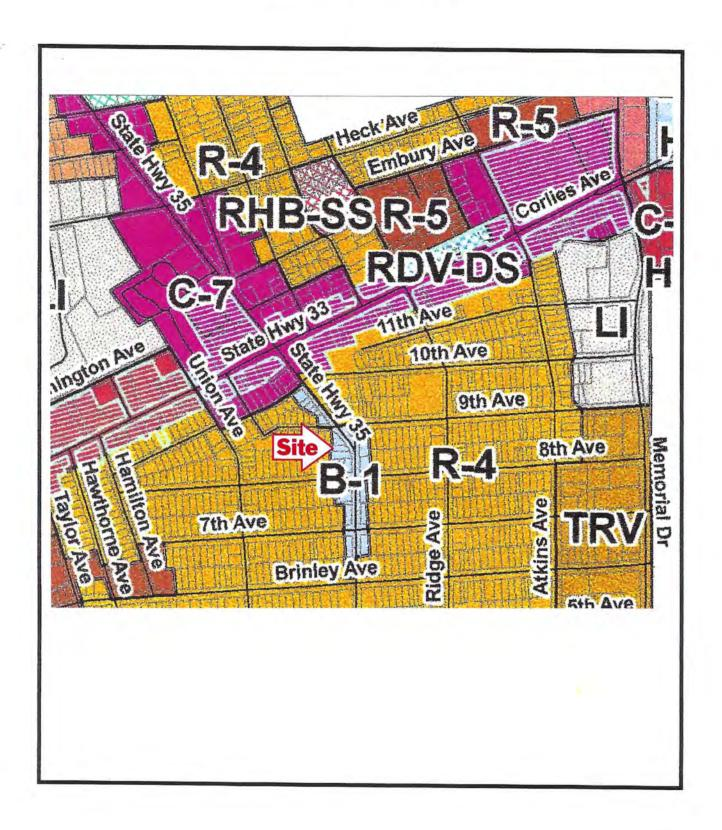




Tax Map Location



Zoning Map



- 2. Family day care
- 3. Home occupation
- 4. Home professional office
- 5. Surface level parking areas for a permitted use
- E. <u>Bulk regulations</u>. See Schedule B-1.

§ 404 COMMERCIAL/MIXED USE/INDUSTRIAL ZONE DISTRICTS

§ 404.01 B-1 - Town Commercial

- A. <u>Purpose</u>. The B-1 Zone District intends to serve the needs of specific surrounding residential neighborhoods by providing for retail sale and service uses. The need to complement and preserve the character of the surrounding residential neighborhoods is paramount.
- B. Permitted uses.
 - 1. Senior Citizen Apartment Building
 - 2. Furniture stores
 - 3. Floor covering stores
 - 4. Home furnishings stores
 - 5. Radio, television & other electronics stores
 - 6. Computer & software stores
 - 7. Musical instrument Stores
 - 8. Music stores (CDs, cassettes, videos, records)
 - 9. Hardware stores
 - 10. Grocery (except convenience) stores
 - 11. Convenience stores
 - 12. General stores
 - 13. Retail bakeries
 - 14. Delicatessens
 - 15. Butcher shops
 - 16. Fish & seafood markets

- 17. Fruit & vegetable markets
- 18. Beer, wine & liquor stores
- 19. Pharmacies & drug stores
- 20. Cosmetics, beauty supplies & perfume store
- 21. Food (health) supplement stores
- 22. Health & personal care stores
- 23. Family clothing & apparel stores
- 24. Lingerie and corset stores
- 25. Swimwear stores
- 26. Jewelry stores
- 27. Shoe stores
- 28. Hobby, toy & game stores
- 29. Bicycle stores
- 30. Sporting goods stores (excluding firearms)
- 31. Firearms and ammunition dealers
- 32. Arts & craft shops
- 33. Family bookstores
- 34. Magazine/newspaper stands
- 35. Department stores
- 36. General merchandise stores
- 37. Florists / flower shops
- 38. Gift shops
- 39. Greeting card stores
- 40. Seasonal holiday stores
- 41. Christmas tree sales (outdoor)
- 42. Office equipment, supplies & stationery stores
- 43. Pet food & pet supplies stores
- 44. Tobacco shops

45.

Art dealers

46.	Antique shops
47.	Garden Centers / Nurseries
48.	Commercial banking
49.	Savings institutions
50.	Bank
51.	Credit unions
52.	Consumer lending
53.	Real estate credit
54.	All other nondepository credit intermediation
55.	Financial clearinghouse & reserve activities
56.	Investment banking & securities dealing
57.	Securities brokerage
58.	Direct life Insurance carriers
59.	Direct health & medical insurance carriers
60.	Insurance agencies & brokerages
61.	Claims adjusting
62.	All other insurance related activities
63.	Offices of real estate agents
64.	Offices of real estate appraisers
65.	Other activities related to real estate
66.	Consumer electronics & appliances rental
67.	Video tape & disc rental
68.	Home health equipment rental
69.	Consumer goods rental
70.	Musical instrument rental
71.	General rental centers
72.	Private or Public Elementary, Middle or High School

Early childhood education center

73.

74.	Vocational School
75.	Sports & recreation instruction
76.	Art, music, dance & martial-arts instruction
77.	All other miscellaneous schools & instruction
78.	Offices of physicians (excluding mental health)
79.	Offices of physicians, mental health
80.	Offices of dentists
81.	Offices of chiropractors
82.	Offices of optometrists
83.	Offices of physical, occupational and speech therapists, and audiologists
84.	Offices of podiatrists
85.	All other outpatient care centers
86.	Diagnostic Imaging centers
87.	Home health care services
88.	Ambulance and first aid services
89.	Nonresidential services for elderly & disabled persons, including adult day care
90.	Child Care Center
91.	Family Day Care
92.	Agents, managers for artists & other public entertainers
93.	Independent artists, writers & performers
94.	Amusement arcades
95.	Billiards / pool halls
96.	Public Community Centers
97.	Public Parks and recreational facilities
98.	Community swimming pool, indoor
99.	Theater, Performing Arts
100.	Places of Worship

101.	Grantmaking foundations
102.	Civic & social organizations
103.	Professional organizations
104.	Labor unions & similar labor organizations
105.	Food service contractors / catering
106.	Banquet facilities
107.	Full-service restaurants
108.	Restaurant
109.	Restaurant, take-out
110.	Snack & nonalcoholic beverage bars
111.	Barber & beauty shops, beauty salons & parlors, hairdressers
112.	Cosmetic salons & cosmetology services
113.	Hotel beauty parlors and beauty shops
114.	Manicure salon or nail services
115.	Wig grooming service
116.	Diet & weight reducing centers
117.	Depilatory salons (hair removal)
118.	Ear piercing services
119.	Electrologist's studio
120.	Electrolysis studio
121.	Scalp treatment
122.	Hair replacement
123.	Tanning salons
124.	Funeral homes
125.	Consumer electronics repair & maintenance
126.	Household item repair and maintenance
127.	Computer & office machine repair & maintenance
128.	Communication equipment repair & maintenance

129.	Commercial equipment (excluding auto & electrical) repair & maintenance
130.	Appliance repair & maintenance
131.	Furniture cleaning, refinishing and repair shops
132.	Musical instrument repair shop
133.	Leather goods repair services
134.	Shoe repair and shoeshine parlors
135.	Bicycle repair shops
136.	Locksmiths
137.	Swimming pool cleaning and maintenance services
138.	Coin-operated laundries & drycleaners
139.	Dry-cleaning & laundry services (excluding coin-op)
140.	Linen supply
141.	Tailor and mending of garments
142.	Film developing services, retail
143.	Pet grooming services
144.	Offices of lawyers
145.	Offices of certified public accountants
146.	Other accounting services
147.	Architectural services
148.	Landscape architectural services
149.	Professional planning services
150.	Engineering services
151.	Building inspection services
152.	Custom computer programming services
153.	Computer systems design services
154.	Computer facilities management services
155.	Other computer related services
156.	Administration & general management consulting services

157.	Other scientific & technical consulting services
158.	Advertising agencies
159.	Other services related to advertising
160.	Photography studios & videography services
161.	All other professional, scientific & technical services
162.	Office administrative services
163.	Facilities support services
164.	Employment placement agencies
165.	Private mail centers
166.	Quick printing
167.	All other business support services
168.	Travel agencies
169.	Investigation and security services
170.	Security systems services (except locksmiths)
171.	Municipal facilities
172.	Fire department facilities
173.	Public safety facilities
174.	First aid facilities
175.	Board of Education facilities
176.	Greenhouses
177.	Taxi service
178.	Couriers
179.	Local messengers & local delivery
180.	Film & sound recording studios
[NOTE:	Section 404.01.B has been amended per Ordinance No. 02-14 and 03-035]

- C. <u>Conditional uses</u>.
 - 1. Accessory Apartments
 - 2. Restaurant, drive-through

- 3. Centralized telephone utility installations
- 4. Centralized coaxial cable utility installations
- 5. Public Utility Facility
- 6. Electricity regulating substations

[NOTE: The previous section has been amended as per Ordinance No. 03-035]

D. <u>Accessory uses</u>.

- 1. Uses customarily incidental and accessory to a principal permitted use
- 2. Educational support services
- 3. Recreational clubhouse, concession stand
- 4. Outdoor Dining Facility
- 5. Parking for principal use
- 6. Telephone communication distribution
- 7. Coaxial cable communication distribution
- 8. Emergency services radio communication facilities
- 9. Natural gas distribution
- 10. Electric power transmission & distribution
- 11. Public water supply purveyance & distribution
- 12. Sanitary sewer lines

[NOTE: The previous section has been amended as per Ordinance No. 03-035]

E. Bulk regulations. See Schedule B-1.

§ 404.02 B-2 - Professional Office

A. <u>Purpose</u>. The B-2 Zone District seeks to provide for professional office development in designated areas.

B. Permitted uses

- Christmas tree sales (outdoor)
- 2. Commercial banking
- 3. Savings institutions
- 4. Bank

R-1	sen'A Lot Area (1992)	w. (a.u. per acre)	Maximum Floor ≤ Area Ratio	Minimum Lot Width 06 (feet)	Minimum Lot Frontage (feet)	Minimum Lot Depth (feet)	Front Yard Setback	Side Yard Setback	Combined Side	Rear Yard Setback "*	Maximum Percent 55 Building Cover	% Maximum Percent 55 Total Lot Cover	redmuM mumixsM of Stories	Maximum Building (Feet)	muminiM Improvable Area %00 (A.l.M)	In A.I.M Sincle (feet) Sircle
R-2	10,000	4.30	A/N	100	100	100	25	10	25	30*	30%	40%	2.5	35	2,400	32
R-3	7,500	5.80	A/N	75	75	100	20	10	20	30*	30%	45%	2.5	35	2,000	29
R-4	5,000	8.70	N/A	20	20	100	20	2	15	30 *	%09	%59	2.5	32	1,200	23
R-5																
Single-family	5,000	8.70	N/A	20	20	100	20	5	15	30 *	%09	%59	2.5	32	1,200	23
Multi-family	120,000	10	N/A	250	250	250	20	15	30	15	30%	%59	3	48	39,600	129
Town-house	120,000	8	N/A	250	250	250	20	15	30	15	30%	%55	3	48	39,600	129
B-1, C-4, C-6, C-7	15,000	V/A	9.0	100	100	100	15	0/10	25	20	32%	%08	3	48	7,200	55
B-2	20,000	W/A	1.0	100	100	100	20	15	35	20	40%	%02	3	45	8,400	09
B-3	10,000	8	0.7	100	100	100	20	10	20	20	40%	%08	3	32	4,800	45
C-1	2.5 acres	N/A	9.0	200	200	009	20	30	09	40	30%	%59	2	40	84,900	189
C-2, C-3, C-5	50,000	W/A	9.0	200	200	250	40	30	09	40	30%	%59	2	30	19,500	91
П	40,000	W/A	1.6	150	150	200	40	25	90	25	40%	%02	4	09	16,800	84
PUD	See Schedule Section 405	tule Sectio	ın 405													
CIVIC	200,000	W/A	1.0	150	150	150	20	50	150	75	40%	%08	9	100	96,000	201
HD-R-1	1,800	24.2	N/A	30	30	09	*	2	4	3.1	%58	%06	2.5	32	1,000	21
о-дн																
Single-family	1,800	24.2	N/A	30	30	09	**	2	4	3.1	%58	%06	2.5	32	1,000	21
Existing Hotel	3,600	N/A	3.5	09	09	09	*	2	4	3.1	%28	%06	4	90	1,900	28
New Hotel	10,000	W/A	3.5	06	06	09	*	2	9	3.1	%58	%06	4	<u> </u>	5,400	48
HD-R-2	18,000	48	N/A	120	120	120	5	2	4	10	%58	%06	3	40	9,700	64
HD-B-1	3,600	24.2	2.8	30	30	09	0	0	0	3.1	%06	%56	3	32	2,100	30
*	70 777 2011-00	144 03	-4:4-1	-	7				-							

* see Section 411.07 relating to Supplementary Regulations for Decks and Porches

** see Section 413.06 for Supplementary Yard Regulations in Ocean Grove

401 State Route 35 S, Neptune, NJ 07753-4935, Monmouth County

POPULATION

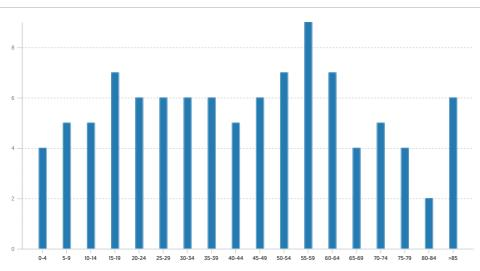
SUMMARY

Estimated Population	37,370
Population Growth (since 2010)	-4.1%
Population Density (ppl / mile)	2,221
Median Age	44.7

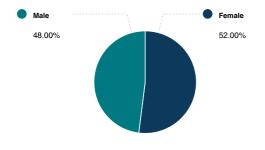
HOUSEHOLD

Number of Households	15,843
Household Size (ppl)	2
Households w/ Children	6,701

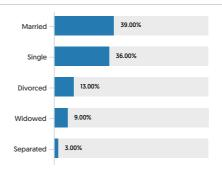
AGE



GENDER



MARITAL STATUS



HOUSING

SUMMARY

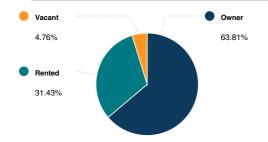
Median Home Sale Price	\$320,200
Median Year Built	1976

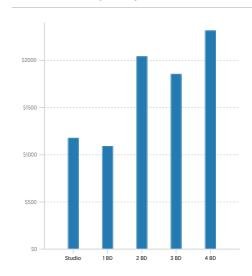
STABILITY

Annual Residential Turnover	9.98%

OCCUPANCY

FAIR MARKET RENTS (COUNTY)



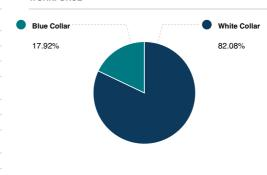


QUALITY OF LIFE

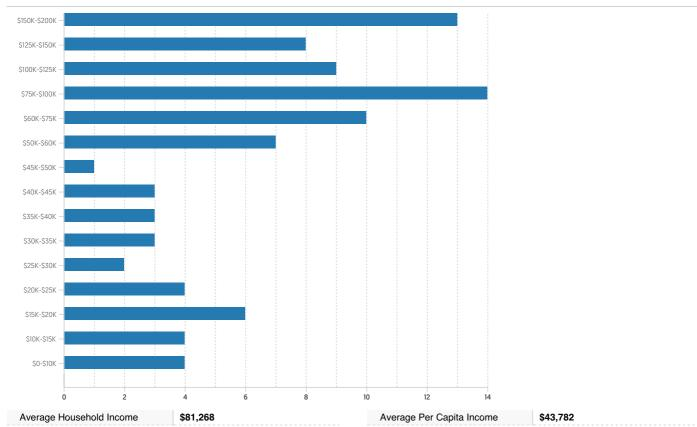
WORKERS BY INDUSTRY

Agricultural, Forestry, Fishing	9
Mining	
Construction	1,096
Manufacturing	862
Transportation and Communications	1,025
Wholesale Trade	442
Retail Trade	2,115
Finance, Insurance and Real Est ate	1,268
Services	7,941
Public Administration	1,310
Unclassified	

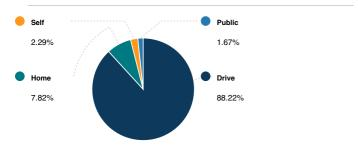
WORKFORCE



HOUSEHOLD INCOME



COMMUTE METHOD



WEATHER

January High Temp (avg °F)	41.2
January Low Temp (avg °F)	23.9
July High Temp (avg °F)	82.7
July Low Temp (avg °F)	66.1
Annual Precipitation (inches)	48.66

Median Travel Time

25 min

EDUCATION

EDUCATIONAL CLIMATE INDEX (1)



HIGHEST LEVEL ATTAINED

Less than 9th grade	619
Some High School	1,717
High School Graduate	6,814
Some College	6,590
Associate Degree	2,364
Bachelor's Degree	8,959
Graduate Degree	2,960

(1) This measure of socioeconomic status helps identify ZIP codes with the best conditions for quality schools. It is based on the U.S. Census Bureau's Socioeconomic Status (SES) measure with weights adjusted to more strongly reflect the educational aspect of social status (education 2:1 to income & occupation). Factors in this measure are income, educational achievement and occupation of persons within the ZIP code. Since this measure is based on the population of an entire ZIP code, it may not reflect the nature of an individual school.

(2) Powered by Liveby. Information is deemed reliable but not guaranteed. Copyright © 2021 Liveby. All rights reserved.

SCHOOLS RADIUS: 1 MILE(S)

PUBLIC - ELEMENTARY

Distance	Grades	Students	Students per Teacher	SchoolDigger.com Ra ting (1)
0.53	K-5th	384	10	1
0.64	Pre-K-8th	261	7	2
0.72	Pre-K-8th	213	7	1
0.85	4th-6th	370	8	
0.91	Pre-K-5th	281	10	1
	0.53 0.64 0.72 0.85	0.53 K-5th 0.64 Pre-K-8th 0.72 Pre-K-8th 0.85 4th-6th	0.53 K-5th 384 0.64 Pre-K-8th 261 0.72 Pre-K-8th 213 0.85 4th-6th 370	0.53 K-5th 384 10 0.64 Pre-K-8th 261 7 0.72 Pre-K-8th 213 7 0.85 4th-6th 370 8

Community Rating (2)

Midtown Community Elementary School	
Bradley Beach Elementary School	
Woodrow Wilson	
Dr. Martin Luther King Upper Elementary School	
Gables Elementary School	

PUBLIC - MIDDLE/HIGH

	Distance	Grades	Students	Students per Teacher	SchoolDigger.com Rating (1)
Neptune High School	0.64	9th-12th	1,270	11	1
Bradley Beach Eleme ntary School	0.64	Pre-K-8th	261	7	2
Woodrow Wilson	0.72	Pre-K-8th	213	7	1
Monmouth County Ac ademy Of Allied Healt h And Science	0.81	9th-12th	306	11	5

Neptune Middle Scho	0.86	6th-8th	704	8	2
ol					

	Community Rating (2)
Neptune High School	5
Bradley Beach Elementary School	
Woodrow Wilson	
Monmouth County Academy Of Allied Health And Science	
Neptune Middle School	

PRIVATE

Early Childhood Cent 0.54 Pre-K-Pre-K 141	Distance	Grades	Students	Classrooms	Community Rating (2)
	0.54	Pre-K-Pre-K	141		

(1) SchoolDigger Ratings provide an overview of a school's test performance. The ratings are based strictly on test score performance for that state's standardized tests. Based on a scale of 1-5. (@ 2006-2016 SchoolDigger.com) (2) The community rating is the overall rating that is submitted by either a Parent/Guardian, Teacher, Staff, Administrator, Student or Former Student. There will be only one rating per school. Based on a scale of 1-5. (3) Powered by Liveby. Information is deemed reliable but not guaranteed. Copyright @ 2021 Liveby. All rights reserved

LOCAL BUSINESSES	RADIUS: 1 MILE(S)
	* * *

EATING - DRINKING

	Address	Phone #	Distance	Description
Rosa's Kitchen	1429 8th Ave	(732) 682-8215	0.05	Eating Places
One Stop Deli Grocery & Foo d Store LLC	1323 9th Ave	(609) 508-1820	0.05	Eating Places
Dunkin' Donuts	1400 Corlies Ave	(732) 774-6110	0.16	Doughnuts
Local Smoke Bbq LLC	719 State Route 35 S	(732) 455-8888	0.2	Barbecue Restaurant
Cove II	1231 9th Ave	(732) 775-4445	0.25	Delicatessen (Eating Place s)
The Cove	1231 9th Ave	(732) 775-4445	0.25	Eating Places
Kellys Corner Tavern	35 State Route 35 N	(732) 775-9517	0.27	Tavern (Drinking Places)
Ala. Foodini's Catering	1528 State Route 33	(732) 775-3663	0.3	Caterers
Gg's Catering	302 Atkins Ave	(848) 459-6888	0.31	Caterers
Jabbo Inc	1706 State Route 33 Ste 4	(732) 774-2201	0.4	Fast-Food Restaurant, Chai

SHOPPING

Address	Phone #	Distance	Description
223 State Route 35 S	(732) 775-2718	0.11	Seafood Markets
78 State Route 35 S Ste A	(732) 455-3078	0.14	Home Centers
1344 Corlies Ave	(732) 774-4064	0.16	Convenience Stores, Chain
506 Atkins Ave	(908) 309-5912	0.3	Fruit And Vegetable Market s
1118 7th Ave	(732) 403-9730	0.4	Paint
116 3rd Ave	(732) 775-0551	0.42	Variety Stores
25 4th Ave	(732) 988-7171	0.43	Grocery Stores, Independe nt
716 Main St	(732) 776-7118	0.5	Grocery Stores
716 Main St	(732) 776-7118	0.5	Grocery Stores
705 Brinley Ave	(973) 741-8005	0.51	Vitamin Food Stores
	223 State Route 35 S 78 State Route 35 S Ste A 1344 Corlies Ave 506 Atkins Ave 1118 7th Ave 116 3rd Ave 25 4th Ave 716 Main St 716 Main St	223 State Route 35 S (732) 775-2718 78 State Route 35 S Ste A (732) 455-3078 1344 Corlies Ave (732) 774-4064 506 Atkins Ave (908) 309-5912 1118 7th Ave (732) 403-9730 116 3rd Ave (732) 775-0551 25 4th Ave (732) 988-7171 716 Main St (732) 776-7118 716 Main St (732) 776-7118	223 State Route 35 S (732) 775-2718 0.11 78 State Route 35 S Ste A (732) 455-3078 0.14 1344 Corlies Ave (732) 774-4064 0.16 506 Atkins Ave (908) 309-5912 0.3 1118 7th Ave (732) 403-9730 0.4 116 3rd Ave (732) 775-0551 0.42 25 4th Ave (732) 988-7171 0.43 716 Main St (732) 776-7118 0.5 716 Main St (732) 776-7118 0.5